

Underground Utility
District 18-1, Bridge
Street – State Route
99 to Second Street:
Public Hearing

**Benjamin Moody Deputy Public Works Director – Engineering** 

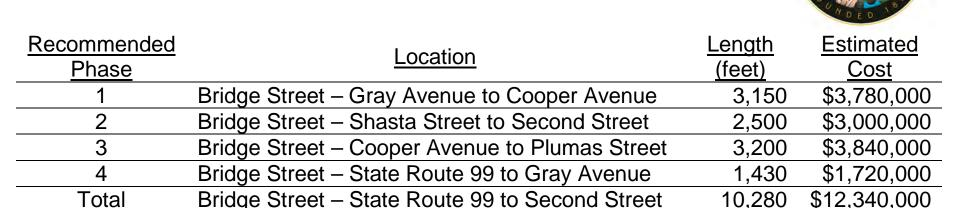
### Background

 December 2016: Council elects to prioritize Bridge Street for Rule 20A funds, as below:

<u>Priority</u>	<u>Location</u>
1-a	Bridge Street – Gray Avenue to Plumas Street
1-b	Bridge Street - Shasta Street to Second Street
1-c	Bridge Street – State Route 99 to Gray Avenue

 Cost per lineal foot has increased significantly, requiring project phasing

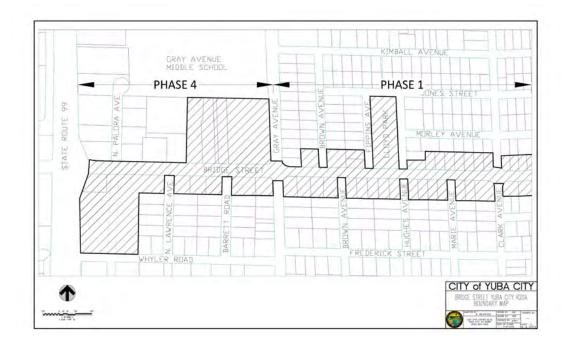
#### **Project Phasing**



Note: Bridge Street from Plumas Street to Shasta Street has already been completed.

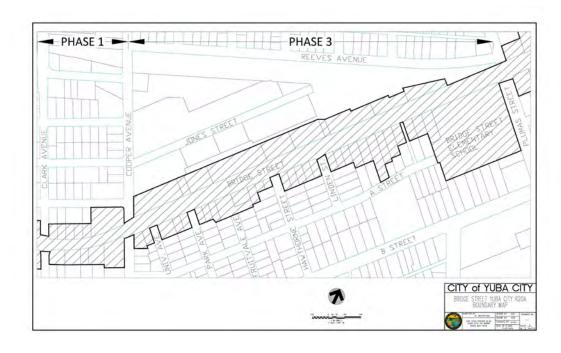
## Vicinity Map





# Vicinity Map





# Vicinity Map





#### Recommendation

- A. Adopt a Resolution establishing Underground Utility District No. 18-1 along both sides of Bridge Street between State Route 99 and Second Street, including north of the 5<sup>th</sup> Street Bridge approach to Aylor Avenue, in accordance with the attached Underground Utility District No. 18-1 Area Map.
- B. Authorize the City Manager to enter into necessary agreements with involved parties to facilitate the undergrounding of existing aerial utilities in Underground Utility District No. 18-1.